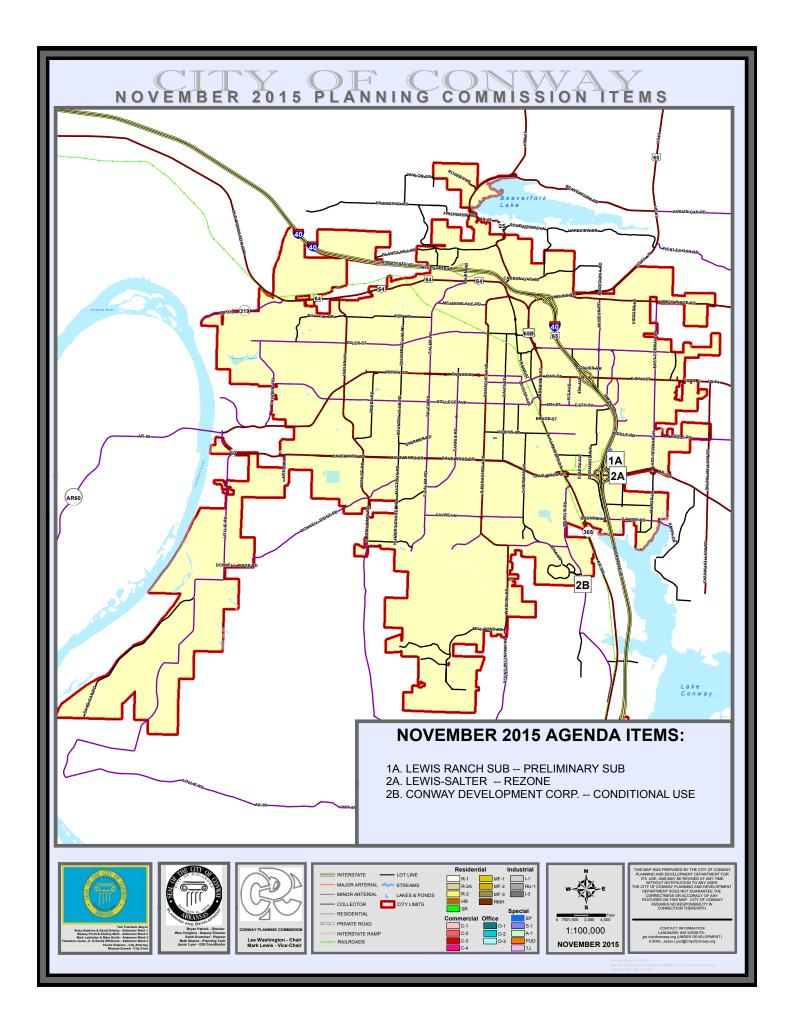
Conway Planning Commission

7:00pm November 16, 2015 810 Parkway Avenue This page intentionally left blank



Call to Order

Introduction & Chairperson Remarks

Minutes: October 19, 2015

- 1. Subdivision and Replat A. Lewis Ranch Subdivision, Phase 1 Preliminary Subdivision
- 2. Annexation, Zoning and Conditional Use (Requires Public Hearing)
 - A. Lewis Rezoning Request: I-1, I-3, A-1 to C-3
 - B. Conway Development Corporation Request for Conditional Use Permit
- 3. Discussion
 - A. 2016 Planning Commission Nomination Schedule

Adjourn

Planning Staff Development Review/

Minor Subdivision Reports to the Planning Commission

The following items have been reviewed and approved by the Director of Planning and Development and are being reported to the Planning Commission as required by the Zoning and Subdivision Ordinances:

A. Development Reviews

- Vic Worley Office Building, 1237 Front Street
- · Ida Burns Elementary Addition, 1201 Donaghey Avenue
- Conway High School Indoor Practice Facility, 2300 Prince Street
- Canant Commercial Center, 855 South German Lane
- Lewis Crossing Lot 9, 1125 Amity Road
- B. Lot Splits, Lot Mergers, and Minor Subdivisions (filed for record)
 - Cambridge Village Subdivision [filed; L-263]
 - Kid's Play Replat [filed; L-264]
 - Navistar Addition [minor plat submitted for review]

Planning Commissioners

Lee Washington, Chairman Mark Lewis, Vice-Chairman Marilyn Armstrong Justin Brown Matthew Brown

Stan Hobbs **Bryan Quinn** Jerry Rye Wendy Shirar Anne Tucker

Contact the Planning Commission by email at conwayplanning@gmail.com

SUBDIVISION COMMITTEE WILL MEET @ 6:40 in the downstairs conference room in City Hall

The Conway Planning Commission makes recommendations to the City Council on public hearing items The City Council will make a final decision on these items using the Planning Commission recommendations as a guide.

Items not approved by the Planning Commission may be appealed to the City Council within 30 days after Planning Commission denial. If an item is appealed to the City Council, a public notice sign will be placed on the property at least 7 days prior to the City Council meeting. A public notice will also be placed on the City's website: www.cityofconway.org.

Items reviewed at tonight's Planning Commission meeting may be considered by the City Council as early as November 24, 2015.

LEWIS RANCH PHASE 1 PRELIMINARY SUBDIVISION

APPLICANT

William Major Lewis Trust* and Crain Investments, LP *P.O. Box 10646 Conway, AR 72034

STAFF REVIEW BY

Scott Grummer, City Planner 1201 Oak Street Conway, AR 72032

SITE DATA

Location. Property located along Amity Road, north of Dave Ward Drive, south of Middle Road, and west of Enterprise Avenue.

Legal Description. On file

Site Area. 16.61 acres

Current Zoning. I-1 (Intermediate Industrial) and A-1 (Agricultural). Request for rezoning C-3 (Highway Shopping District) has been made. Refer to item 2A in this report.

Existing Structures. Two metal buildings ($12,100\pm$ s.f. total), one wooden structure ($1350\pm$ s.f.), various mobile homes for sale, and other mobile structures.

Overlay. None

STAFF COMMENTS

This subdivision divides the property to provide lots for commercial development along Interstate 40.

STAFF RECOMMENDATIONS

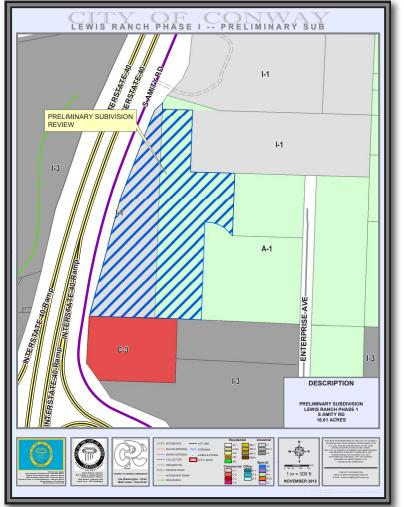
Staff recommends approval of this subdivision subject to amended punch list. *The Planning Commission must consider Item 1.*

CONWAY CITY PLANNING DEPARTMENT REVIEW LEWIS RANCH, PHASE 1 PRELIMINARY SUBDIVISION SUBMITTED BY: WILLIAM MAJOR LEWIS TRUST and CRAIN INVESTMENTS, LP OCTOBER 30, 2015

This review lists the changes and/or additions as required by the Conway Subdivision Ordinance for preliminary plat approval.

BASIC INFORMATION NEEDED ON THE PLAT

1. The present zoning classification, if any, of the land to be subdivided/replatted and of the adjoining land contiguous to the boundary of the proposed subdivision/ replat is needed. A request for Re-zoning the subject property to C-3 has been received. <u>The Planning</u> <u>Commission must approve this request or these</u>



conditions must be corrected.

- 2. The layout of all proposed sidewalk systems are needed, along with relevant dimensions and bearings. Sidewalks on both sides along the proposed road are needed per City Engineering specification.
- 3. Street names that are not similar to existing street names are needed for all proposed streets. City Engineering requests the newly proposed road to be called "Amity Road", and the existing Amity Road section south of the north intersection be changed to a new name.
- 4. Lot lines with appropriate dimensions are needed. Please change the dashed lines representing ROW dedication for the roundabout at the Proposed Road & Amity Road intersection on the West Boundary line, add appropriate dimensions and bearings, and note the area inside as "ROW dedication per this plat".
- 5. The source of water supply must be shown as serviced by Conway Corporation
- 6. The method of disposal of waste water must be shown as serviced by Conway Corporation
- 7. A phasing plan outlining the boundaries for each phase and the location of all CAGIS monuments for the subdivision is needed. A minimum of two CAGIS monuments shall be placed in each subdivision or subdivision phase exceeding ten (10) acres. Proposed location of CAGIS monuments need to be indicated on plat.



8. The Certificate of Preliminary Plat Approval Signor should be changed to Lee Washington, Chair.

ADDITIONAL INFORMATION NEEDED, BUT NOT ON THE PLAT

- 9. The direction of flow of all water courses entering the tract shall be indicated.
- 10. The direction of flow of all water courses leaving the tract shall be indicated.
- 11. The drainage area of all water courses above the points of entry shall be noted.
- 12. The downstream drainage channel and drainage structures substantially impacted by the subdivision/replat shall be shown.
- 13. Improvement plans, including typical cross sections and centerline profiles for any new street system, are needed.
- 14. Improvement plans for any new drainage system, including location, size and construction of drainageways and structures and typical cross sections and centerline profiles are needed.
- 15. The Certificate of Preliminary Engineering Accuracy is needed on each set of street and drainage plans.
- needed on each set of street and drainage plans.
 A draft of any Bill of Assurance proposed for the subdivision generally describing proposed covenants, restrictions and conditions applicable to the property included in the submitted plat is needed.
 Sidewalks are required along both sides of all streets within all zoning districts within Conway city limits and within the Conway Territorial Jurisdiction. Proposed sidewalks along newly Proposed Street should be shown on both sides of road.

17. Where a subdivision/replat involves property other than entire lots that have already been through the subdivision process, copies of a deed or deeds dated on a date no less than ten years prior to the filing of the plat are needed to assure that no parcels less than five acres in area are being created through this platting.

STREET DESIGN REQUIREMENTS

- 18. The minimum horizontal radii of all streets must conform to the Master Street Plan and the requirements of Table 1, Street Classification & Design Standards, City of Conway in the Subdivision Ordinance. The C-1 curve radius being 340' is less than the required minimum of 600'. City Engineering approves this reduced radii.
- 19. State Fire Code 503.0.5 states that dead-end fire apparatus access roads in excess of 150 feet in length shall be provided with an approved area for turning around fire apparatus. Anything other than the following cul-de-sac requirement must be approved by the Conway Fire Marshall.

SIDEWALK DESIGN REQUIREMENTS

OTHER REQUIREMENTS

21. In addition to the requirements established herein, all subdivision plats shall comply with all other applicable rules, regulations and laws including but not limited to the Growth Plan (Comprehensive Plan), the Conway Zoning Ordinance, building and housing codes, and any other regulations adopted by the City Council and any regulations or special requirements of the State Health Department, State Highway & Transportation Department, or other appropriate State agencies.

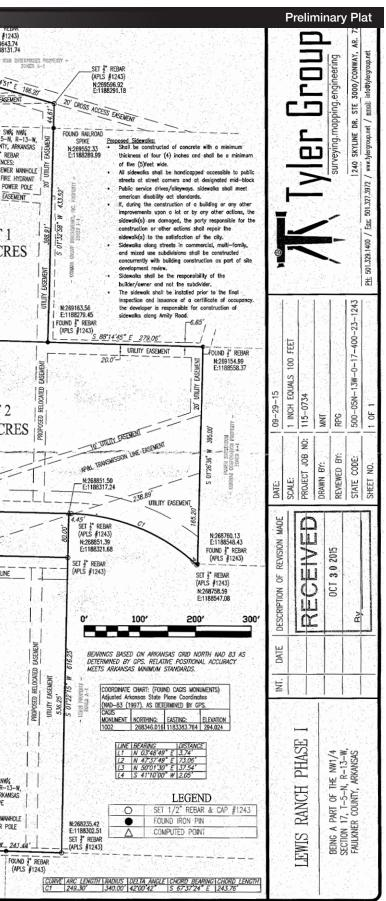
AUTHORIZATION TO PROCEED

22. Receipt of an approved or conditionally approved copy of the Preliminary Plat, together with an approved copy of the Improvements Plan shall constitute authorization of the Planning Commission for the developer to proceed with the preparation of the Final Plat, the installation of improvements, and the staking out of lots and blocks. The developer, after conditional approval of the Preliminary Plat, shall complete all improvements required under this regulation.

EXPIRATION OF PLAT

23. Plats will expire at the end of one year from acceptance of the Preliminary Plat unless an extension is requested and granted by the Planning Commission. The Lewis Ranch Phase I will expire on 10/30/2016.

LEWIS RANCH (APLS #1243) N:269643.74 E:1188131.74 FGISTERE N:269619.62 E:1188102.97 STATE 0 FOUND 1 REB ARKANSAS PHASE NO. 1243 SIGNATURE N:269570.39 E:1188049.00 LYING IN THE NW% SECTION 17, T-5-N, R-13-W FAULENER COUNTY, ARKANSAS SET TREBAR NAL LAND NE CORNER SWA NWA ECTION 17, T-5-N, R-13-W, AULKNER COUNTY, ARKANSAS LEGAL DESCRIPTION (LOTS 1, 2, AND 3, LEWIS RANCH PHASE I): FOUND 2" REBAR BEING A PART OF THE NW OF SECTION 17, T-5-N, R-13-W, FAULKNER COUNTY, ARKANSAS MORE PARTICULARLY DESCRIBED AS FOLLOWS: COMMENCING AT A 1.5" PIPE AT THE SW CORNER OF THE SE! NW BEING THE POINT OF BEGINNING; THENCE ALONG THE SOUTH N13'E 44.4' - SEWER MANHOLE N29'W 57.0' - FIRE HYDRANT LINE OF SAID NW, N88'16'27"W 408.25 FEET TO A FOUND & REBAR LYING ON THE EASTERLY RIGHT OF WAY OF INTERSTATE 40; THENCE OF AUY LEANING SAID SOUTH LINE, ALONG SAID EASTERLY RIGHT OF WIN, NO346'49'E 3.74 FEET TO A FOUND & REDAR (APLS \$1243); THENCE N1331'49'E, 774.40 FEET TO A SET & REDAR (APLS \$1243); THENCE N20'59'49'E 598.50 FEET TO A SET & REDAR (APLS \$1243); N52'W 59.4' - POWER POLE 15' UTILITY EASEMENT Tim Tyler THENCE N4733'49'E 73.06 FEET TO A FOUND 3 REBAR LYING ON THE EAST LINE OF THE WI NWE THENCE N50'01'30'E 37.54 FEET: THENCE LEAVING SAID EASTERLY RIGHT OF WAY, \$73"34"51"E, 166.20 FEET; THENCE \$01"32"58"W 433.52 FEET TO A FOUND 2" REBAR Surveying & (APLS #1243): THENCE S88'14'45"E 279.06 FEET TO A FOUND * REBAR: THENCE S01'26'36"W 395.00 FEET TO A FOUND * REBAR (APIS \$1243); THENCE S41'10'00'W 2.05 FEET TO A SET \$" REBAR (APIS \$1243); THENCE WITH A CURVE TURNING TO THE LEFT WITH AN ARC LENGTH OF 249.30 FEET, A RADIUS OF 340.00 FEET, AND A CHORD BEARING AND DISTANCE OF N67'37'24'W, 243.76 FEET TO A Mapping LOT 1 SET 1' REBAR (APLS 1/243); THENCE NB8/37/45/W 4.45 FEET; THENCE SOI*22/15/W 616.25 FEET TO A SET 1' REBAR (APLS 1/243) LING ON THE SOUTH LINE OF SAUD SET INTERNET ALONG SAID SOUTH LINE, NB8/16/27/W 241.44 FEET TO THE POINT OF BEGINNING, CONTAINING 16.62. ACRES WORE OR LESS. No. 379 3.13 ACRES AMITY ROAD ARKANSAS 15' UTUTY EASEMENT CERTIFICATE OF OWNER WE THE UNDERSIGNED, OWNERS OF THE REAL ESTATE SHOWN AND DESCRIBED HEREIN, DO HEREBY CERTIFY THAT WE HAVE LAUD OFF, PLATTED, AND SUBBOMDED AND DO HEREBY LAY OFF, PLAT, SUBBONDE SAID REAL ESTATE IN ACCORDANCE WITH THIS PLAT. DATE OF EXECUTION DATE OF EXECUTION OWNER/DEVELOPER: OWNER/DEVELOPER: SET 2" REBAR (APLS #1243) WILLIAM MAJOR LEWIS TRUST PO BOX 10646 CONWAY, AR 72033 CRAIN INVESTMENTS, LP PO BOX 6070 SHERWOOD, AR 72124 SOURCE OF TITLE: DEED BOOK _____ PAGE . CERTIFICATE OF PRELIMINARY SURRYING ACCURACY I TIMOTHY P, TYLER, HEREBY CERTIFY THAT THIS PLAT CORRECTLY REPRESENTS A BOUNDARY SURVEY MADE BY ME AND BOUNDARY MARKERS AND LOT CORREGS SHOWN HEREON ACTUALLY EXIST AND THEIR LOCATION, TYPE AND MATERIAL ARE CORRECTLY SHOWN AND MINIMUM REQUIREMENTS OF THE ARRANSAS MINIMUM STANDARDS FOR LAND SURVEYORS HAVE BEEN MET. LOT 2 5.24 ACRES SET 1 REPAR (APLS #1243) N:269011.61 E-118783:54 DATE OF EXECUT SIGNED TIM P. TYLER TIM P. TYLER REGISTERED LAND SURVEYOR NO. 1243 STATE OF ARKANSAS 40' BUILDING LINE SET } 20' UTILITY FASEMEN <u>CERTIFICATE OF PRELIMINARY PLAT APPROVAL</u> THIS PLAT HAS BEEN GIVEN PRELIMINARY PLAT APPROVAL ONLY AND HAS NOT BEEN APPROVED FOR RECORDING (APLS #124 251 W 568.50 20X50 EASEMEN PURPOSES AS A PUBLIC RECORD. THIS CERTIFICATE SHALL EXPIRE O DATE OF EXECUTION:_____ PROPOSED ROAD (80' R/W) SET 2" REBAN 40 SIGNED JON ARMS, \$ 88'37'45" 8 CONWAY PLANNING COMMISSION CHAIRMAN INTERSTATE 20' UTILITY EASEMENT NOTE 40' BUILDING LINE EVERY LOT MUST SLOPE TO A STREET OR TO A DRAINAGE EASEMENT, FIRE HYDRANTS SHALL BE PLACED SO THAT THE EVEN TO MOST SLOPE TO A SINCE TO A SINCE OF ON THE ADDRESS SUBJECTS OF THE MORANT AND A SINCE DE PORCES OF THE MORANT LOCATED ON THE SAME STREET. LOTS IN A RESIDENTIAL SUBDINISION SHALL BE NO MORE THAN 600 FEET FROM THE HYDRANT LOCATED ON THE SAME STREET. IRON PINS ARE SET AT ALL LOT CORNERS AND AT POINTS OF CURVE, LOTS WITH ROUNDED CORNERS ARE 31.50° RADIUS. UNLESS NOTED OTHERWISE, DISTANCES ON CURVES ARE CHORD DISTANCES, ALL EASEMENTS SHALL BE FOR ACCESS, GENERAL UTILITIES AND OR DRAINAGE. BUILDING LINES ARE 75' UNLESS NOTED OTHERWISE. ALL EASEMENTS ARE AS SHOWN. THE EPROP COUNTES AND ON GRANNED BOLDING LINES ARE 73 GREES HOLED UNDERNEE. THE SPROPERTY IS SERVICED BY CONWAY UTILITIES. CONWAY, ARKANSAS, FAULKNER COUNTY. ZONED C-3. DATE OF SURVEY: 09-24-15 11년 11년 THIS PLAT WAS PREPARED BY TIM P. TYLER, ARKANSAS PROFESSIONAL LAND SURVEYOR NO. 1243 240 SKYLINE DRIVE, SUITE 3000, CONWAY ARKANSAS 72032 PHONE 501-329-1400 LOT 3 **7.28 ACRES** This Site LEWIS RANCH PHASE 16.62 ACRES N:268242.69 E:1188061.19 CAGIS MON -1 SW CORNER SEX NW4 SECTION 17, T-5-N, R-13-W, FAULKNER COUNTY, ARKANSAS N:268346.02 E:1183383.76 N:268258.72 E:1187653.37 FOUND 1 REBAR (APLS #1243) FOUND 1.5" PIPE REFERENCES: S86'E 13.6' - SEWER MANHOLE S53'E 11.1' - POWER POLE 88"16'27" W N 88 16'27" W 241 44 FOUND FREBAR N 88'16'27" W 649 P.O.B. 15' EASEMENT N:268254.99 E:1187653.12 CONHAT MA SUSDA - CRAIN PROPERT ZONED C-3 VICINITY MAP



BILL LEWIS REZONING A-1 (AGRICULTURAL), I-1 (INTERMEDIATE INDUSTRIAL) AND I-3 (INTENSIVE INDUSTRIAL) AND TO C-3 (HIGHWAY SHOPPING DISTRICT)

APPLICANT

William Major Lewis Trust P.O. Box 10646 Conway, AR 72034

STAFF REVIEW BY

Bryan Patrick, Director of Planning 1201 Oak Street Conway, AR 72032

SITE DATA

Location. Northeast corner of Amity Road / I-40 and Dave Ward Drive

Site Area. 64 acres +/-

Existing Structures. Two metal buildings (12,100± s.f. total), one wooden structure (1350± s.f.), various mobile homes for sale, and other mobile structures.

Current Zoning. A-1 (Agricultural), I-1 (Intermediate Industrial), and I-3 (Intensive Industrial)

Requested Rezoning. C-3 (Highway Shopping District)

Overlay District. None

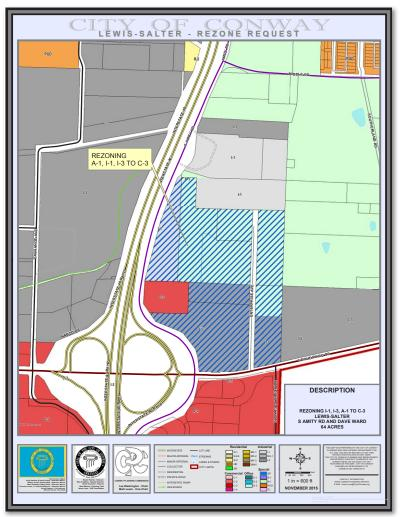
Comprehensive Plan. The Comprehensive Plan shows this property as appropriate for commercial and general industrial.

Projected Traffic Impact. With the existing industrial and agricultural zoning with maximum allowed buildout, around 1500 vehicle trips per day can be expected. With a rezoning to C-3 and used for auto sales, general retail, and restaurants, traffic generation will increase greatly. However, vehicle trips per day are difficult to determine without specific defined commercial functions. With a maximum build out as allowed under C-3 zoning, traffic generation could be as high as 15,000 vehicle trips per day.

Utility Infrastructure. Conway Corporation Engineering will review and consider the adequacy of existing infrastructure. Extensions and re-routing of utilities may be required. Easements will likely be required to provide for future area development.

Flood/Drainage. The property is not within any flood plain or flood way.

Street Improvements. The intersection of Dave Ward Drive and I-40/Amity Road is scheduled for substantial road improvements, in conjunction with the Lewis Crossing shopping center on the south side of Dave Ward, two large roundabouts. On the south, an I-40 ramp and Amity Road

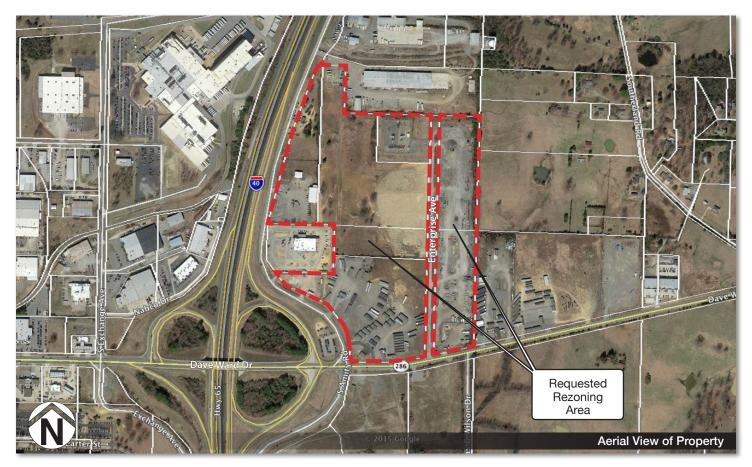


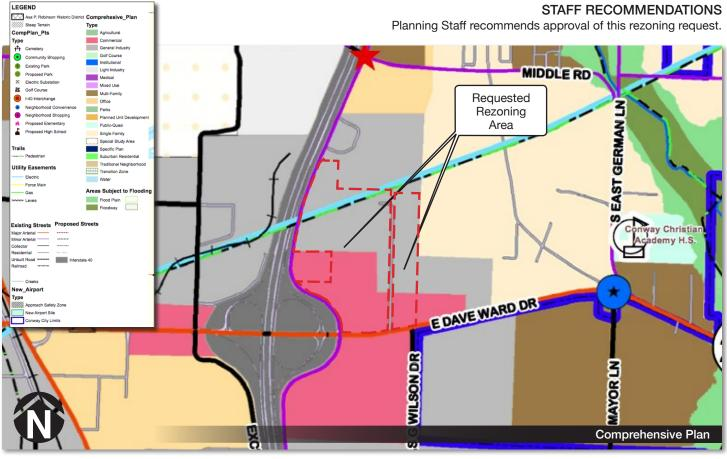
improvements are planned. There is an existing undeveloped Enterprise Avenue right of way running north-south through the requested property. The City Street Department is working with the developer to construct this street and incorporate it into the Dave Ward Drive improvements and provide an additional northern connection to Amity Road. In the near future, there will be an adequate street network to serve the development of the requested property.

Conway 2025. Conway 2025 does not contain any specific statements directly applicable to this request.

STAFF COMMENTS

This property has been zoned industrial and agricultural since the 1980s or earlier. The property was initially seen as an appropriate area to develop large manufacturing facilities. However, with interstate frontage the area is more desirable for commercial development. The Comprehensive Plan anticipated a change in a portion of the area from industrial to commercial. The property is currently used for auto sales, mobile homes sales, and gas field services. In 2012. Crain Kia rezoned an adjoining 5 acre tract to C-3 to develop a car dealership. This 5 acre property is surrounded by the requested property. This area is transitioning from an industrial area to a commercial area. Planned street improvements will help ease area access. Staff Recommendations





CONWAY DEVELOPMENT CORPORATION REQUEST FOR CONDITIONAL USE PERMIT 2B

CONWAY DEVELOPMENT CORPORATION CONDITIONAL USE PERMIT REQUEST TO ALLOW HOSPITAL SERVICES IN RU-1 (RESTRICTED USE)

APPLICANT

William Adkisson representing: **Conway Development Corporation** PO Box 996 Conway, AR 72033

STAFF REVIEW BY

Bryan Patrick, Director of Planning 1201 Oak Street Conway, AR 72032

SITE DATA

Location. 2255 Sturgis Road. Lying between the entrance to the Meadows Technology Park and Happy Valley Drive.

Site Area. 9.53 acres +/-

Existing Structures. None

Current Zoning. RU-1 (Restricted Use)

Requested Conditional Use Permit. To allow hospital services.

Overlay District. None

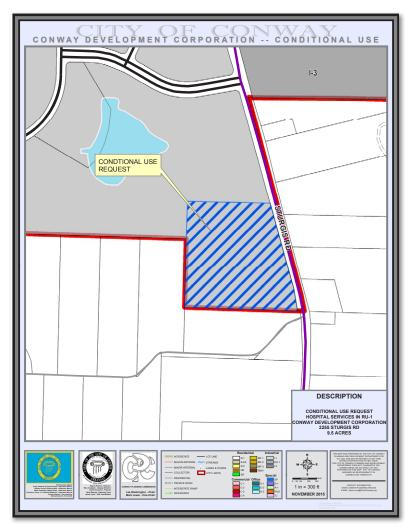
Comprehensive Plan. The Comprehensive Plan shows this property as appropriate for office.

Projected Traffic Impact. Under the current RU-1 zoning and with maximum development as a large office facility, the requested property would generate around 1826 vehicle trips per day. If the property were used for a large full service hospital with emergency services, 2916 vehicle trips per day could be expected. A more accurate number based on beds could be determined at 11.81 vehicle trips per day per bed. The application does not provide a bed count.

Flood/Drainage. No part of the requested property is within any flood plain or flood way.

Street Improvements. No street improvements are planned for Sturgis road abutting this property at this time. The new southern I-40 interchange should be completed in the near future.

Conway 2025. Not directly applicable

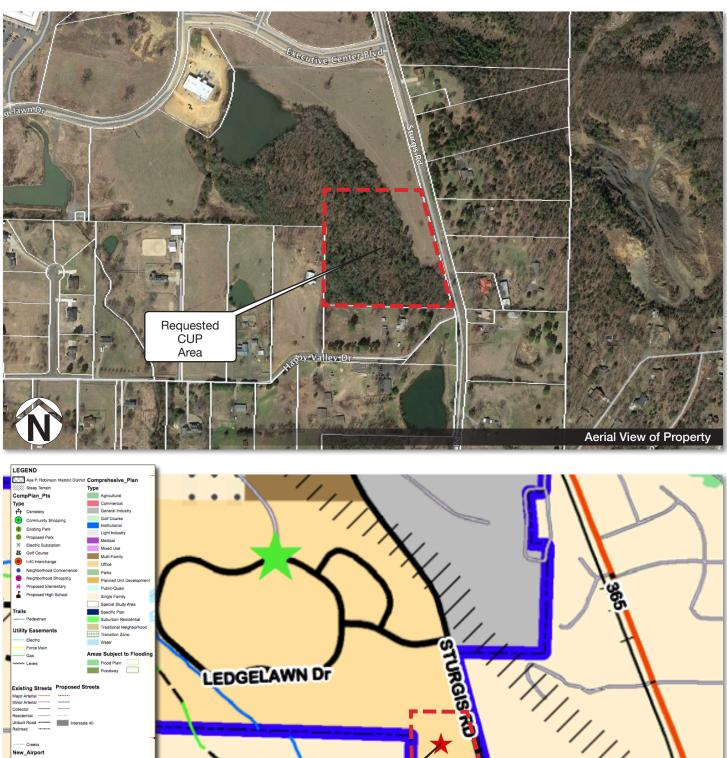


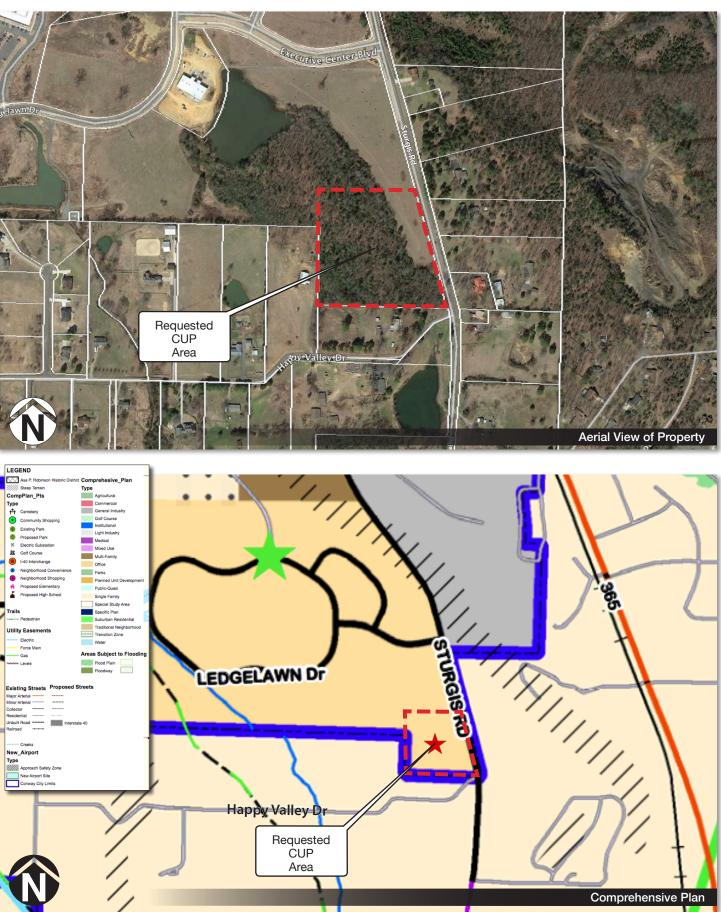
STAFF COMMENTS

The conditional use permit application is for hospital services. The application does not provide any information beyond this basic request. The applicant can provide additional information at the public hearing concerning; services offered, size, number of patients, etc.

STAFF RECOMMENDATIONS

A hospital at this location would seem to fit the overall intent and scheme of the Meadows Tech Park. However, the Planning Commission should weigh additional information provided by the applicant and public to make a determination. Planning Staff does not offer any suggested conditions at this time. The Planning Commission should craft appropriate conditions based on information gathered at the public meeting.





13

Proposed Schedule for the Nomination of 2016 Planning Commission Members

Two new members will be needed in 2016 to fill Lee Washington's Lee Washington resides in Ward 3 and Stan Hobbs in Ward 2. and Anne Tucker's positions. Anne Tucker has opted to step in and complete Stan Hobbs' term, which ends in 2017. The two new 5 year terms will expire in 2020.

City wide representation is a desirable trait of the Planning Commission. Not including the Lee Washington or Stan Hobbs and accounting for Mark Lewis' recent move, the Planning Commission consists of: Ward 1: 2 members Ward 2: 2 member

- Ward 3: 1 member
- Ward 4: 3 members

Ideally, the new members would represent a combination of Wards 1, 2 and 3.

Nine nominee applications were accepted by the November 2 deadline plus one additional application that was received on November 3. It was left to the discretion of the Planning Commission as to whether or not to consider this late application. All forms were forwarded to the Planning Commission members to begin the nominee interview process.

The Planning Commission should select two nominee recommendations for the City Council at the November 16, 2015 meeting.

	STEP	DATE	ACTION	DAYS PRIOR TO TERM EXPIRATION	DAYS REQ'D PRIOR TO TERM EXPIRATION
	1	October 1, 2015 (Thursday)	Planning Commission advertises for nominations	91	90
	2	October 19, 2015 (Monday) October Planning Commission Meeting	Planning Commission discusses nomination process and creates nomination committee(s)	74	N/A
	3	October 30, 2015 (Friday)	Planning Commission closes	63	60
4 November 1 to November 15, 2015 Nominee interviews, discussion and select				lection	
	5	November 16, 2015 (Monday) November Planning Commission Meeting	Planning Commission chooses and submits nominees to the City Council. Nominee choices are released to the media	46	30
	6	November 17 to December 7, 2015	City Council takes under advisement for 21 Days (20 req'd)	23	10
	7	December 8, 2015 (Tuesday) First December City Council Meeting	City Council notifies Planning Commission of action	22	

